

Cities & Health



ISSN: (Print) (Online) Journal homepage: https://www.tandfonline.com/loi/rcah20

Designing healthier neighbourhoods: a systematic review of the impact of the neighbourhood design on health and wellbeing

Janet Ige-Elegbede, Paul Pilkington, Judy Orme, Ben Williams, Emily Prestwood, Daniel Black & Laurence Carmichael

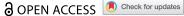
To cite this article: Janet Ige-Elegbede, Paul Pilkington, Judy Orme, Ben Williams, Emily Prestwood, Daniel Black & Laurence Carmichael (2020): Designing healthier neighbourhoods: a systematic review of the impact of the neighbourhood design on health and wellbeing, Cities & Health, DOI: 10.1080/23748834.2020.1799173

To link to this article: https://doi.org/10.1080/23748834.2020.1799173



Routledge Taylor & Francis Group

ORIGINAL SCHOLARSHIP





Designing healthier neighbourhoods: a systematic review of the impact of the neighbourhood design on health and wellbeing

Janet Ige-Elegbede 📭, Paul Pilkington 📭, Judy Orme, Ben Williams 🕞, Emily Prestwood, Daniel Black 🕻 and Laurence Carmichaeld

^aCentre for Public Health and Wellbeing, University of the West of England, Bristol, UK; ^bAir Quality Management Resource Centre, University of the West of England, Bristol, UK; Daniel Black + Associates | db+a, Bristol, UK; WHO Collaborating Centre for Healthy Urban Environments, University of the West of England, Bristol UK

ABSTRACT

Several studies have investigated the impact of neighbourhood design on health and wellbeing, yet there are limited reviews investigating the quality of the evidence and the most effective interventions at a population level. This systematic review aims to clarify the impact of the neighbourhood design on health and wellbeing and evaluate the quality of the evidence underpinning such associations. Eight electronic databases were searched for studies conducted between 2000 and 2016. Additional searches were conducted on Google to identify potentially eligible grey literature. A total of 7694 studies were returned from the literature search, and a final selection of 39 studies were deemed eligible for inclusion. Quality appraisal was conducted using the Quality Assessment Tool for Quantitative Studies. Findings from the studies showed important associations between neighbourhood design principles such as walkability, access to green space and amenities on health and wellbeing. Findings from this review also highlight areas with inconsistent findings and gaps in the evidence for future research.

ARTICLE HISTORY

Received 26 July 2019 Accepted 7 May 2020

KEYWORDS

Neighbourhood design; health and wellbeing

Introduction

As research into the impact of neighbourhood environment on health advances (Renalds et al. 2010, Barton et al. 2015, Public Health England 2017, Smith et al. 2017), it is essential to evaluate the strength and quality of the evidence to identify the most effective interventions and understand the mechanism underpinning such interventions. Such mechanisms are likely to differ depending on the characteristics of a population. This review aims to fill this gap by providing a thorough assessment of the strength and quality of the evidence. Findings from this review can provide local policymakers with a range of evidence-based interventions about aspects of the neighbourhood environment that will have the greatest impact on health and wellbeing of specific population groups. The study also provides the basis for an economic evaluation of the impact of neighbourhood design on health and wellbeing. This research is part of a larger UPSTREAM project that aims to investigate the barriers and opportunities for integrating health and wellbeing into upstream urban development decision-making (Black et al. 2018)

Neighbourhoods are places people dwell, work and have a sense of belonging (Bird et al. 2017). The environments and neighbourhood people live in can have a profound impact on their health and wellbeing (Dannenberg et al. 2011, Bird et al. 2018). Neighbourhood design that promotes a healthy lifestyle can improve the health and wellbeing of residents (Lees et al. 2014). Street connectivity, land use mix and access to amenities and services are essential features of good neighbourhood design. A poorly designed neighbourhood adversely affects the health and wellbeing of everyone living in it (Public Health England 2017).

Besides, three important features of neighbourhood design: completeness, compactness, and connectivity are essential for promoting healthy behaviours (Blackson 2012). A complete neighbourhood is one that maximises land use to cater for a range of activities (including business, social, and religious activities) to meet the requirements of people living in the area (The Young Foundation 2010, Barton et al. 2015). The compactness of a neighbourhood refers to the situation of places within walking distances to amenities and facilities, while connectivity not only deals with public transport options that connect neighbourhoods but also encompasses opportunities for social connectedness within neighbourhoods. Higher-density development in which a variety of land uses are located such that residents and workers are within walking distance of many destinations are likely to promote social interaction (Lees et al. 2014, Bird et al. 2017).

The impact of the neighbourhood environment on health can be felt across the life course (Villanueva et al. 2013, Gustafsson et al. 2013, 2014). Evidence

from longitudinal studies suggests that living in poorly designed neighbourhoods with high level of neighbourhood deprivation, neighbourhood crime, and poor housing condition can significantly increase the risk of low birth weight (O'campo et al. 1997, Schempf et al. 2009) and can affect health and wellbeing of adolescents (Boardman and Saint Onge 2005, Villanueva et al. 2013). Children are highly influenced by their neighbourhood environment. Barriers to physical activity at the neighbourhood level can influence a child's long-term behavioural pattern (Fiechtner et al. 2015). Several aspects of neighbourhood design including the presence of public open space and neighbourhood connectivity can optimise opportunities for social interactions (Beard and Petitot 2010) and address social issues such as loneliness among older adults (Ige et al. 2019).

Evidence from several systematic reviews investigating aspects of the built environment that impact on health and wellbeing reiterate the importance of neighbourhood walkability (Renalds et al. 2010) and infrastructural improvements including access to open space (Smith et al. 2017) on inequalities, behavioural and health outcomes. These reviews and indeed other existing reviews (Van Cauwenberg et al. 2011, Twohig-Bennett and Jones 2018) provide useful evidence; however, the findings are limited to specific health outcomes arising from selected aspects of neighbourhood design. There is a dearth of systematic review that examines all possible health outcomes arising from the design of the neighbourhood. Such evidence is needed to provide a holistic overview of the range of health outcomes associated with neighbourhood design across the life course. This study aims to systematically review the impact of neighbourhood design on health and wellbeing. In addition to the aforementioned aim, this study also provides the basis for subsequent economic evaluation of the impact of neighbourhood design on health and wellbeing.

Methods

Search strategy

The decision to focus on the neighbourhood design stems from a broader mapping exercise of the key features of the built environment that impacts health and wellbeing. This mapping exercise was conducted using the Barton and Grant (2006) health map and the Public Health England Spatial Planning for Health Tool (Public Health England 2017). An initial scoping exercise was performed on Google scholar to compile a list of databases from previous reviews across similar areas (Durand et al. 2011, Mackenbach et al. 2014). The scoping exercise enabled the identification of search terms. The search terms were categorised into three-word

groups relating to the characteristic neighbourhood design, health outcomes and study type. Following an initial draft of search terms, subject area experts were contacted to verify and refine the terms. A pilot search was performed by the project researcher in one database (MEDLINE) to test the search strategy and refine the search terms before the full search was undertaken. A structured search for published literature was conducted by the project researcher across eight electronic databases (MEDLINE, PsychINFO, Cumulative Index to Nursing & Allied Health Literature, Applied Social Sciences Index and Abstracts, Cochrane Database of Systematic Reviews, SocINDEX, Econlit, Allied and Complementary Medicine) to identify relevant publications from January 2000 to November 2016. Additional searches were conducted on google and google scholar to locate potentially eligible studies and grey literature. This was combined with hand-searching of reference lists. All authors were involved in identifying relevant literature. This study was conducted in accordance with the Preferred Reporting Items for Systematic Reviews and Meta-Analyses (PRISMA) checklist (Liberati et al. 2009, Swartz 2011).

Eligibility

Studies were eligible for inclusion in the review if they met the following criteria: (1) report on measurable associations between health outcomes (primary or secondary) and any characteristics of neighbourhood design. (2) are published in English language between January 2000 to November 2016 with full text in a peerreviewed journal or nationally recognised stakeholder website. (3) are conducted in a high-income country according to the World Bank categorisation (World Bank 2017).

Qualitative studies were excluded from this review as the focus on identifying any measurable impact on health outcomes of the neighbourhood environment on health precludes the inclusion of qualitative variables. Also, the quantitative results from this study formed the basis for the development of an economic modelling exercise reported elsewhere (UPSTREAM 2018).

All studies retrieved from the search database were exported to RefWorks for duplicate removals. Studies were screened by titles, abstract and full text against the inclusion and exclusion criteria. Two reviewers (J. I. and P.P.) independently assessed the quality of selected studies and extracted relevant data.

Data extraction

A standardised data extraction tool was created on Microsoft Word to report key characteristics and findings from eligible studies. Information about the author(s), year of publication, location of study, variable of interest relating to neighbourhood design,

characteristics of the study population, key findings, and quality rating were all extracted unto the data extraction sheet.

Quality appraisal

Quality appraisal was performed using the Quality Assessment Tool for Quantitative Studies by the Effective Public Health Practice Project (EPHPP). This tool has received good recommendations based on construct validity and acceptable content (Jadad et al. 1996, Mulrow et al. 1997) and has been used for similar reviews (Chillón et al. 2011, Fitzpatrick-Lewis et al. 2011, Ige et al. 2018). The tool consists of six quality assessment domains: The probability that the study participants are representative of the target group (selection bias); the design of the study; the control of confounding factors; the concealment of participants and researchers (blinding); the reliability and validity of data collection methods; reporting of withdrawals and dropout rate. (Mulrow et al. 1997, Thomas et al. 2004, Jackson and Waters 2005). Each component includes a standardised set of questions and answers to determine the component quality rating as strong, moderate or weak. The overall quality rating for each study was determined as strong, moderate or weak based on the rating of the six components. Studies with no weak rating for any of the six components were rated strong, studies with only one weak rating for any of the six components were rated moderate while studies with more than one weak rating for any of the six components were rated weak.

Results

Our search database returned a total of 7694 studies. Duplicates were removed, leaving a total of 7039 studies. These studies were screened for eligibility by titles and abstracts, followed by full-text screening. A final selection of 39 studies was included in the review. Over a quarter (n = 11) of included studies were cross-sectional studies with limited sample size. Eight of the included studies were cohort studies, two were longitudinal studies, seven were quasiexperimental studies and the rest included other study designs. Over 40% of the included studies (n = 17) were rated as weak quality based on study design and methodological rigour. These studies were excluded from the final analysis. The final analysis reported in this review comprises of 22 studies deemed to be of moderate (n = 13) and strong (n = 9) quality. Seven of these were conducted in the United States; two were conducted in Canada, and nine studies were conducted in other parts of Europe including the UK. Two studies were conducted in Australia, and one study was conducted in New Zealand. Figure 1 shows a detailed breakdown of the search strategy

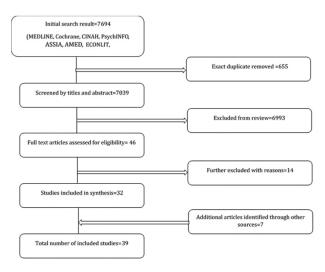


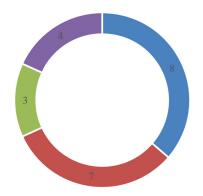
Figure 1. Study selection process for neighbourhood design.

Findings of the review

Eight of the 22 studies analysed in this review discussed the impact of green space and public open space on health and wellbeing while seven studies examined the role of neighbourhood walkability and connectivity on health and wellbeing. Access to amenities and transport facilities was discussed in three studies, while four studies investigated the impact of neighbourhood quality on health and well-being. (Figure 2).

The impact of green space and public open space

The findings from the studies listed under this category showed potential benefits of green space on behavioural outcomes such as increased physical activity (Picavet et al. 2016; Sugiyama et al. 2010) and on reduction of mortality (Villeneuve et al. 2012, Mueller et al. 2016) and risk factors for cardiovascular diseases (Paquet et al. 2014, Tamosiunas et al. 2014).



- The impact of green space and public open space
- The role of neighbourhood walkability and connectivity
- The impact of access to amenities and public transport
- The quality of the neighbourhood environment

Figure 2. Breakdown of studies included in the review.

However, negative associations were reported between green space and risk of asthma (Andrusaityte et al. 2016) and findings were inconclusive for mental health (Annerstedt et al. 2012) (Table 1).

Andrusaityte et al. (2016) found that proximity to green space measured using the Normalised Difference Vegetation Index (NDVI) was associated with asthma among children. The authors reported that the risk of asthma among 4-6-year-olds increased significantly by 43% with an interquartile increase in greenness within 100 m of residential address, while close residence to a city park was not statistically significantly associated with asthma risk. The cohort study by Villeneuve et al. (2012) reported that an increase in the interquartile range of green space was associated with a decrease in nonaccidental mortality (RR = 0.95, 95%CI = 0.94-0.96). The association was strongest for reduced mortality from respiratory diseases (R = 0.91, 95%I = 0.89-0.93). Tamosiunas et al. (2014) conducted a cohort study to determine the associations between proximity to green space and the prevalence of cardiovascular diseases. The authors reported that residential distance to green space was not associated with any health-related variable of interest. However, the prevalence of cardiovascular risk factors and diabetes was found to be significantly lower among park users than non-park users. Also, compared to non-park users, park users were less likely to be obese (OR = 0.75, 95%CI = 0.64-0.84, P = 0.001) and had a lower prevalence of diabetes mellitus (OR = 0.72, 95% CI = 0.58-0.90, P = 0.031). A quasi-experimental study investigating the impact of features of green space on recreational walking found that proximity to attractive open space was associated with higher levels of recreational walking (OR = 1.38, 95%CI = 1.10-1.73, P < 0.01) (Sugiyama *et al.*, 2010).

Mueller et al. (2016) in their health impact assessment to determine the number of preventable premature deaths associated with exposure to green space, reported that compliance with international exposure recommendations for access to green space, physical activity, air pollution noise and heat could prevent 20% of annual mortality. Findings from Picavet et al. (2016) showed that urban green space was associated with more time spent cycling and participating in sports and less time spent gardening and doing odd jobs. In contrast, agricultural green space was associated with less time spent cycling and participating in sports and more time spent gardening and doing odd jobs. A longitudinal study by Paquet et al. (2014) investigated the associations between the size of public open space and the incidence of prediabetes/diabetes, hypertension, dyslipidaemia, and abdominal obesity. The authors reported that one standard deviation increase in median NDVI was associated with a 25% lower risk of developing pre-diabetes/diabetes (RR = 0.75, 95% CI = 0.69-0.83, P < 0.0001). The mental health and behavioural impact of neighbourhood green qualities

were investigated in the study by Annerstedt et al. (2012). There was no significant association between the neighbourhood green quality investigated and mental health. However, the authors reported a significant association between physical activity and access to serene neighbourhoods among women.

The role of neighbourhood walkability and connectivity

Neighbourhood walkability was associated with a positive impact on mental health (Berke et al. 2007), reduced incidence of hypertension (Chiu et al. 2016), diabetes (Paquet et al. 2014), lower risk of disability (Freedman et al. 2008) and reduced air pollution (James et al. 2015). No significant association was reported on the impact of neighbourhood walkability on BMI (Sriram et al. 2016) while Mecredy et al. (2011) reported negative associations between walkability and physical activity. (Table 2).

Berke et al. (2007) cross-sectional study reported a significant association between increased neighbourhood walkability and reduced self-reported depressive symptoms among men (OR for IQR of walkability score = 0.31–0.33, P = 0.02). Chiu et al. (2016) cohort study assessed the effect of moving from a neighbourhood of low walkability to higher walkability areas on the incidence of hypertension. The authors reported a significantly lower risk of hypertension among people who moved from areas of low walkability to high walkability compared with those who remained in areas of low walkability (Hazard ratio = 0.46, 95%CI = 0.26-0.81, P < 0.01). Findings from the longitudinal study by Paquet et al. (2014) showed that an increase in neighbourhood walkability was associated with a significant decrease in the incidence of pre-diabetes/diabetes (RR = 0.88, 95% CI = 0.80-0.97, P = 0.01). James et al. (2015) conducted a cohort study to assess the links between neighbourhood walkability and ambient air pollution among women in the United States. The authors reported a positive correlation between neighbourhood walkability and the concentration of PM2.5.

A cross-sectional study to investigate the associations between neighbourhood walkability and BMI found no significant association between higher walk score and BMI or overall obesity. However, people living in highly walkable areas had significantly lower odds of abdominal obesity (waist circumference> 88 cm) compared to counterparts living in less walkable areas (OR = 0.72, 95%CI = 0.53-0.99) (Sriram et al. 2016). The study by Mecredy et al. (2011) was conducted to evaluate the associations between street connectivity and physical activity among students in 6th to 10th grade across 180 Canadian schools. The findings showed that compared to those living in the highest street connectivity quartile, those in the second (RR = 1.22, 95%CI = 1.110-1.35) third

Quality of study S Compared to non-users, park users were less likely to smoke (NDVI) within buffers of 100 m, 300 m and 500 m from home 300 and 500 m was associated with higher risk of asthma. An asthma (OR 1.43, 95% CI 1.10 to 1.85). 100≤ median and the significant in the adjusted models. Distance to parks was also The authors found that an increase in the interquartile range increased risk of CVD in relation to the accessibility of green spaces was only statistically significant among men and not associated with prevalence of any health-related variable of regularly(OR = 0.82.95%CI = 0.69-0.97, P = 0.001, $X^2 = 14.6$), physically inactive (OR = 0.74, 95%CI = 0.64–0.84, P < 0.001 $X^2 = 21.1$), to have high levels of fasting glucose ($\geq 7.0 \text{ mmol}/$ L) OR = 0.67, 95%CI = 0.55-0.83, P = 0.004 X^2 = 10.9), have address of participants. Increase in the NDVI in buffers of 100 distance to a city park > 1000 m (OR 1.47, 95% CI 0.56 to 3.87). not significantly associated with increased risk of asthma in with a decline in rate of non-accidental mortality (RR = 0.95 95%CI = 0.94-0.96). Reductions in mortality with increased cause of death with the strongest association in the order; (RR = 0.95, 95%CI = 0.92-0.97) and Ischemic heart disease (RR = 0.95, 95%Cl = 0.94-0.97). Estimates were unchanged Surrounding greenness was measured using an average of The pattern of associations was similar but not statistically residential green space was observed for each underlying respiratory disease (RR = 0.91, 95%CI = 0.89-0.93), stroke (IQR)of green space, using a 500 m buffer, was associated factors and prevalence of diabetes was significantly lower IQR increase in NDVI-100 m significantly increased risk of Result showed that the prevalence of cardiovascular risk be obese(OR = 0.75, 95%CI = 0.64-0.84, P = 0.001) and $P = 0.036 \text{ X}^2 = 6.63$) and quality of life (OR = 0.63, 95% satellite-based normalised Difference Vegetation Index among park users than non-park users. However, the CI = 0.46 - 0.85, P = 0.012, $X^2 = 8.82$) and had a lower women. Residential distance to green spaces was not poor self-rated health (OR = 0.6995%CI = 0.56-0.83, prevalence of diabetes mellitus (OR = 0.72, 95% interest. Hazard ratio1.36 95%CI = 1.03-1.80 after adjusting for ambient air pollution both adjusted and unadjusted models CI = 0.58 - 0.90, P = 0.031, $X^2 = 4.65$) Location(s) Lithuania Cardiovascular diseases measured objectively using Lithuania Canada Anthropometric measurement was also assessed Asthma measured by response of parents to alongside self-reported data obtained via laboratory analysis of cholesterol, blood. standardised asthma questionnaire Health outcome(s) questionnaire Mortality objectively using a standardised protocol Distance to urban green space defined Green space was defined as city parks measured using geo-coding software. Neighbourhood greenness measured using the Landsat satellite and NVDI Accessibility of urban green space N/hood design Indicator larger than one hectare 45-72 years N = 575,000Population ≥35 years N = 51124-6 years N = 1489Children Adults Adults design^a Cohort Cohort Study Case-C Andrusaityte author, year et al. 2016 et al. 2012 Tamosiunas et al. 2014 Villeneuve First

Table 1. Main findings from studies on the impact of green space and public open space.

_	7	`	
ч	ź)	
	_	ン	

Quality of study M

	g P					
	Main findings	Findings showed that 20% of annual mortality can be prevented by complying with international recommendations for performance of physical activity, exposure to air pollution, noise health and access to green space. An increase in physical activity was associated with highest decline in preventable deaths, followed by reduced exposure to air pollution and traffic noise. Compliance with international recommendations increased average life expectancy by 360 days (95%CI = 219–493) and resulted in economic savings of 9.3 (95%CI = 49–13.2) hilling finer year	Findings suggest that being active was not associated with the overall percentage of green but urban green pace was associated with more time spent cycling (β 1 km = 0.17, 95% CI = 0.009-0.25) and sports (β 1 km = 0.07, 95% CI = 0.02-0.13) and less time spent gardening (β 1 km = -0.28, 95%CI = -0.36to -0.21) and doing odd jobs (β 1 km = -0.20, 95%CI = -0.29 to -0.11). In contrast, more agricultural green was associated with less time spent cycling (β 1 km = -0.15, 95%CI -0.13 to -0.04) and sports (β 1 km = -0.04, 95%CI -0.13 to -0.04) and sports on gardening (β 1 km = 0.16, 95%CI 0.05 to 0.15). Green space within 1 km radius was associated with fewer depressive complaints (β 1 = -0.27 95%Ci = -0.04 to -0.11) and better physical	For which the state of property of the state of public open spaces was also associated with lower risk of developing prediabetes/diabetes (RR = 0.75 95% CI = 0.69 to 0.0001). No significant associations were found for businessing and dyclinidaemia	Finding is showed that shorter distance to attractive open spaces was associated with higher levels of recreational walking (OR = 1.38, 95%CI = 1.10–1.73, P < 0.01). However, adults with larger attractive open spaces within 1.6 km to their home reported higher odds of being able to walk 150 minutes or more in a week (OR = 1.39 95% CI = 1 08–1 79)	The authors reported that mental health was not affected by access to green qualities investigated (Access to space OR (men) = 1.1, P = 1.74, OR (women) = 1.1, P = 0.54) (Access to serene OR (men) = 0.9, 95%Cl = 0.5–1.6, P = 0.77, OR (women) = 0.8 95%Cl = 0.5–1.2, P = 0.29). However, there was a significant interaction between physical activity and access to serene (OR = 0.2 95%Cl = 0.06–0.9 P = 0.05)/access to space (OR = 0.3 95%Cl = 0.1–0.9 P = 0.045) among women only.
	Location(s)	Spain	Netherlands	Australia	Australia	Sweden
	Health outcome(s)	Premature deaths, life expectancy and economic impacts	Physical activity and general health measured using Netherlands questionnaire data, and examination by trained personnel	Incidence of pre-diabetes/diabetes, hypertension, dyslipidaemia and abdominal obesity	Recreational walking determined from self-reported Australia data	Mental health measured by responses to selfadministered questionnaires
	N/hood design Indicator	Access to green space, physical activity, air pollution, noise and heat. These variables were measured using existing WHO and European Commission guidelines	Green-space measured using satellite data	neighbourhood walkability, presence of Public Open Spaces (POS) assessed using GIS data	Attractiveness, size and proximity too neighbourhood open spaces measured using GIS data	Green qualities in neighbourhood (serene, wild, lush etc.) assessed using GIS data
	Population	Barcelona residents >20 years Estimates were based on data from 1,357,361 residents	Adults (20–59 years) N = 4796	Adults≥ 18 years N = 3205	Adults 18 years or older intending to move to new home	Adults 18–80 years (mean age = 50) N = 24,945
ntinued).	Study design ^a	HIA	y	-	O	Cohort
Table 1. (Continued).	First author, year	Mueller <i>et al.</i> 2016	Picavet <i>et al.</i> 2016	Paquet <i>et al.</i> 2014	Sugiyama et al. 2010	Annerstedt et al. 2012

Table 2. Main findings from studies on the role of neighbourhood walkability and connectivity.

First author, year	Study design ^a	N/hood design First author, vear Study design ^a Ponulation Indicator		Health outcome(s)	Location(s)	Main findings	Quality of
Berke <i>et al</i> , 2007	C-S	Older adults ≥65 years N = 740	Neighbourhood walkability measured by linking data from a previous longitudinal study with GIS data	Depression (measured by the Centre for Epidemiologic Studies Depression Scale)	USA	After adjusting for potential confounders, there was a significant association between neighbourhood walkability and depressive symptoms in men. Odds ratio for IQR of walkability score ranged from 0.31–0.33, P = 0.02. No significant association was observed for women in adjusted or non-adjusted models	` ` `
Chiu <i>et al.</i> 2016	Cohort	Adults=20 years N = 32,626	Neighbourhood walkability (defined as Walkscore)	Incidence of hypertension	Canada	There was a significantly lower risk of incident hypertension among people who moved from areas of low walkability-high walkability versus those who moved from an area of low walkability to another area of low walkability (hazard ratio = 0.46; 95% CI = 0.26–0.81 P < 0.01). The crude hypertension incident rates were 18.0 per 1000 person-years (95%CI = 11.6–24.8) among participants who moved from areas of low- low walkability and 8.6 per 1000 person-years (95%CI = 5.3–12.7) among those who moved from areas of low walkability-high walkability (P < 0.001). The authors reported no significant differences in the hazard of annual health examination between	v
James <i>et al.</i> 2015	C-S	Women 30–55 years N = 62,588	Neighbourhood walkability measured using census and GIS data	Air pollution (PM 2.5) measured using GIS-based spatiotemporal	USA	After adjusting for potential confounders, the highest tertile of walkability index 1.58 (95%CII.54, 1.62), intersection count 1.20(95%CII.16, 1.24), business count 1.31(95%CI 1.27, 1.35), and population density 1.84 (95% CI1.80, 1.88) was associated higher level of PM _{2.5} µg/m ³ compared to the lowest perfile.	Σ
Sriram <i>et al.</i> 2016	C-S	Older women (63–99 years) N = 6,164	Neighbourhood walkability, measured as Walk Score	Adiposity and BMI	USA	After adjusting for potential confounders, there was no association between higher walk score and BMI or overall obesity. However, respondents living in highly walkable areas (i.e. with higher walk score) had significantly lower odds (OR = 0.72 95%CI = 0.53-0.99) of abdominal obesity (waist circumference >88 cm) when compared to counterparts in less walkable areas (OR = 1.04 95%CI = 0.91-1.18).	Σ
Mecredy <i>et al.</i> 2011	C-S	Students in grade 6–10 from 180 Canadian schools N = 8,535	Street connectivity measured using survey and GIS data	Self-reported physical activity levels	Canada	Street connectivity was measured using data from geographical information system. Physical activity outside the school was measured by self-reported questionnaire. The authors reported that compared to children living in the highest street connectivity quartile, those in the second (RR = 1.22, 95% CI = 1.10–1.35), third (RR = 1.25, 95%CI = 1.31-1.37) and fourth (RR = 1.21, 95%CI = 1.09–1.34) quartile were more likely to engage in higher levels of self-reported physical activity outside the school environment. Area level socio-economic status were not associated with pulvical activity	Σ
Paquet <i>et al.</i> 2014	_	Adults=18 years N = 3205	neighbourhood walkability, presence of Public Open Spaces (POS) assessed using GIS data	Incidence of pre- diabetes/diabetes, hypertension, dyslipidaemia and abdominal obesity	Australia	Walkability was measured using an index of dwelling density, intersection density, land use entropy and retail foot-print. Increase in walkability score was associated with significant decrease in incidence of prediabetes/diabetes (RR = 0.88 95%Cl = 0.80-0.97, P = 0.010). No significant associations were found for hypertension and dyslipidaemia	Σ
Freedman <i>et al.</i> 2008	Not reported	≥ 55 years N = 15,480	Neighbourhood characteristics measured by linking secondary data with GIS data and socio- economic status	Disability	USA	High connectivity of the built environment was associated with reduced risk of limitations in instrumental activities among males (adjusted OR = 0.89, P < 0.05). No association was found between social conditions (immigration, crime and neighbourhood stability) on disability.	Σ

(RR = 1.25, 95%CI = 1.13-1.37) and fourth (RR = 1.21,95%CI = 1.09-1.34) quartile were more likely to engage in higher levels of self-reported physical activity outside the school environment. Another study by Freedman et al. (2008) examined the links between walkability and limitations in carrying out activities of daily living among adults aged 55 and above. The authors reported that high connectivity was associated with a lower risk of having limitations in instrumental activities of daily living among males (OR = 0.89, P < 0.05)

The impact of access to amenities and public transport

Access to amenities and facilities was found to impact positively on mental wellbeing (Melis et al. 2015) and increased physical activity among diverse population groups (Michael et al. 2006, Richardsen et al. 2016). Richardsen et al. (2016) investigated the associations between perceived and objective access to recreational areas and levels of moderate to vigorous physical activity among pregnant women (Table 3). The authors reported that pregnant women residing in neighbourhoods with good access to recreational areas gained nine extra minutes of Moderate to vigorous physical activity (MVPA) per day compared with those living in areas with limited access to recreational facilities ($\beta = 9.14 \ 95\%CI = 2.66-15.62 \ P < 0.01$). A randomised-controlled trial investigating the associations between attributes of the neighbourhood and walking among older adults aged 65 and above found that the presence of shopping malls was associated with neighbourhood walking (OR = 4.73, P = 0.035) (Michael et al. 2006). A cohort study investigating the impact of density and access to public transport among adults aged 20-64 years found that high urban density (Incidence Rate Ratio (IRR) = 0.92, 95%CI = 0.86-0.97) and improved access to public transport (IRR = 0.93, 95%CI = 0.87-0.98) were associated with lower prescription of anti-depressants among men. Accessibility to public transport was associated with a lower prescription of antidepressants among women of all age groups (Melis et al. 2015).

The impact of the quality of the neighbourhood environment

Findings on neighbourhood condition showed significant associations between poor neighbourhood condition and functional loss (Balfour and Kaplan 2002, Schootman et al. 2010). Neighbourhood deprivation was also shown to impact negatively on mental wellbeing (Jokela et al. 2015) (Table 4).

Aa cohort study to investigate the relationship between markers of neighbourhood quality and functional loss among older adults aged 55 years and above found that participants who self-reported problems with their neighbourhood environment were at higher

risks of experiencing overall functional loss (OR = 2.23, 95%CI = 1.08-4.60) and lower-extremity functional loss (OR = 3.12, 95%CI = 1.15-8.51). Inadequate lighting (adjusted OR = 3.20, 95%CI = 1.36-7.56) and excessive noise lighting (adjusted OR = 2.71, 95%CI = 1.38–5.30) showed a strong association with the prevalence of functional loss (Balfour and Kaplan 2002). A casecontrol study by Frei et al. (2013) investigated the associations between residential proximity to a highvoltage power line and the risk of developing Alzheimer's. The authors found no significant association between the two variables investigated but reported a non-significant increased risk for cases diagnosed between 65 and 75 years. Another cohort study by Jokela (2015) investigated the impact of neighbourhood deprivation on wellbeing among adults. The authors reported that neighbourhood deprivation was associated with poorer self-reported health (OR = 1.34 95%CI = 1.23-1.47), higher psychological distress (OR = 1.18 95%CI = 1.08-1.28), and functional health limitations (OR = 1.40 95%CI = 1.15-1.71). A study by Schootman et al. (2010) was conducted to examine the relationship between living in adverse neighbourhood conditions and the incidence of lowerbody functional limitations among adults with diabetes in the US. Neighbourhood condition was assessed by the amount of traffic and industry noise, air quality, the condition of houses, the condition of streets, yards and sidewalks. The authors found that the risk of developing lower-body functional limitations was higher among adults with diabetes living in areas rated as having poor to fair neighbourhood conditions.

Discussion

This review found some evidence to suggest that the design of the neighbourhood environment is associated with health and wellbeing across all age groups. However, the methodological limitations and study design make it difficult to draw any clear causal links between attributes of the neighbourhood design investigated and health outcomes. Nonetheless, findings from this study demonstrate that access and proximity to green space are associated with a reduced risk factor for cardiovascular diseases, diabetes and respiratory diseases among adults. This is corroborated by findings from a meta-analysis of green space exposure and health outcomes where the authors reported a positive association between exposure to green space and reduced incidence of diabetes, asthma, cardiovascular diseases asthma and all-cause mortality (Twohig-Bennett and Jones 2018). However, the revelation from one of the studies that proximity to green space could be associated with an increased risk of asthma among children should be investigated further (Andrusaityte et al. 2016). We also found some evidence to suggest that proximity to green environment could improve levels of physical activity

1	•		`
- (٠	Ė	0

Quality of study	Σ	Σ	v
) Main findings	. Result shows that women residing in neighbourhoods with good access (objective) to recreational areas gained about 9 additional minutes of MVPA/day compared with those living in areas with limited access to recreational facilities ($\beta = 9.14~95\%$ CI = 2.66 – $15.62~P<0.07$). In terms of perceived access to recreational areas, perception of high access to recreational areas was associated with 5 additional minutes of MVPA/day compared to areas perceived to have low access ($\beta = 4.75,95\%$ CI = 0.68 – 8.82 , $P=0.002$). The associations reported was not affected by ethnicity or socio-economic status	After controlling for potential confounders, the presence of a mall was positively associated with neighbourhood walking in the objective model (OR = 4.72, p = .035). No other environmental characteristic showed significant association with walking	After adjusting for some potential confounders, high urban density (Incidence Rate Ratio = 0.92, 95%CI = 0.86–0.97) and high accessibility to public transport (IRR = 0.93, 95% CI = 0.87–0.98) were associated with lower prescription of antidepressants among men age 50–64. Accessibility to public transport was associated with lower prescription of antidepressants among women 20–24 (IRR = 0.94, 95% CI = 0.88–0.99), 34–49 (IRR = 0.95, 95%CI = 0.92–0.99) and 50–64 (IRR = 0.95, 95%CI = 0.92–0.98)
Location(s)	Norway	USA	taly
Health outcome(s)	Moderate-to- vigorous physical activity (MVPA)	Walking	Prescription of antidepressants (used as an indicator of mental health)
N/hood design Indicator	Perceived and objective access to recreational areas in neighbourhood assessed using GIS data	Characteristics of neighbourhood environment (sidewalk quality, neighbourhood graffiti and vandalism (aesthetics), and presence of shopping malls, parks, and trail) assessed by GIS and an audit system	Urban structure characteristic (density, accessibility by public transport, accessibility to services and public spaces). Data on urban characteristics was retrieved from municipality administrative datasets
Population	Pregnant women, mean age/SD 30.1 (4.8) years N = 709	Adults≥65 years N = 105	Adults 20–64 years N = 547,263
Study design ^a	Not specified but possibly a Q	Data was extracted from a RCT	Cohort
First author, year	Richardsen <i>et al.</i> 2016	Michael <i>et al.</i> 2006	Melis et al. 2015

Table 3. Main findings from studies on the impact of access to amenities and public transport.

Table 4. Main findings from studies on the impact of quality of the neighbourhood environment.

Quality of study	S	S	Σ	Σ
Main findings	Participants, aged 55 years and older were followed up for one year. 6.1% reported functional loss. Compared with those who did not report problems with neighbourhood environment, those who reported having problems were at higher risks of experiencing overall functional loss (OR = 2.23, 95%CI = 1.08–4.60) and lower-extremity functional loss (OR = 3.12, 95%CI = 1.15–8.51). Inadequate lighting (adjusted OR = 2.71, 95%CI = 1.36–7.56) and excessive noise lighting (adjusted OR = 2.71, 95%CI = 1.38–5.30) showed strong associations with prevalence of self-reported functional loss.	The association between Alzheimer's disease and residency within 50 m of a power line was not statistically significant (Hazard ratio = 1.04; 95%CI = 0.69–1.56). There was an increased risk for persons diagnosed at ages 65–75 (who lived 50 m from a power line) Adjusted hazard ratio = 0.81, 95%CI = 0.95–3.87, but this was not statistically significant.	Study to investigate the health impact of residential relocation from deprived areas to areas of lower deprivation in England and Wales. Deprivation was measured using the index of multiple deprivation. Neighbourhood deprivation was associated with poorer self-rated health score (OR = 1.34 95%CI = $1.23-1.47$), higher psychological distress (OR = 1.18 95%CI = $1.08-1.28$), and functional health limitations (OR = 1.40 95%CI = $1.15-1.71$).	. Neighbourhood conditions were assessed by 5 markers: condition of houses, amount of traffic and industry noise, air quality, condition of streets and condition of yards and sidewalks. Adjusted model at three year follow up showed that persons with diabetes living in areas rated as fair (OR = 7.79, 95%CI = 1.36–37.55) to poor (OR = 144.6 95%CI = 4.45–775.53) on each of the 5 conditions had higher odds of developing lower-body functional limitations than the referent groups of persons without diabetes who lived in areas rated good-excellent.
Location(s)	USA	Denmark	ž	USA
Health outcome(s) Location(s)	Overall and lower- extremity functional loss	Neurodegenerative conditions	General health	Lower-body functional limitations
N/hood design Indicator	traffic, noise, crime, trash and litter, lighting and public transportation	Residential distance to high voltage power line	Neighbourhood deprivation	Neighbourhood conditions (condition of houses, amount of traffic and industry noise, air quality, condition of streets and condition of yards and sidewalks)
Population	Adults ≥ 55 years	Adults ≥20 years	Adults 16–97 years Mean age (39.5 ± 16.4	Adults 49–65 years
Study design ^a	Cohort	Case-C	Cohort	Cohort
First Study author, year design ^a	Balfour and Cohort Kaplan 2002	Frei <i>et al.</i> 2013	Jokela 2015 Cohort	Schootman Cohort et al. 2010

levels. Hartig et al. (2014) argued that green space provides an opportunity for physical activity, social cohesion, and stress reduction. The evidence linking neighbourhood green quality and mental health was limited; however, physical activity and social cohesion contribute to positive mental health (van den Berg et al. 2019). Co-benefits of neighbourhood greenness on physical activity and mental health was described in one of the studies (Annerstedt et al. 2012).

Findings from our review also demonstrate a significant positive association between neighbourhood walkability and various measures of health and wellbeing. Walkability was strongly associated with reduced risk of developing depressive symptoms among men (Berke et al. 2007), reduced risk of experiencing limitations in instrumental activities of daily living among men (Freedman et al. 2008), reduced incidence of prediabetes and diabetes (Paquet et al. 2014). The evidence linking neighbourhood walkability and physical activity was inconsistent. One of the studies in this review reported a negative association between street connectivity and walking among children and adolescents. Those living in the areas ranked as having the highest street connectivity were reported to engage in less time walking than those living in areas ranked as second and third highest street connectivity (Sriram et al. 2016). Other studies have reported no association between neighbourhood walkability and leisure time physical activity among various groups (Saelens and Handy 2008, Chudyk et al. 2017). This is an area that requires further exploration.

Access to public transport and amenities within the neighbourhood was associated with increased levels of physical activity among several population groups, including older adults and pregnant women. This finding is consistent with previous reviews reporting a positive association between access to amenities on walking and physical activity (Talen and Koschinsky 2013).

Our findings also revealed associations between markers of neighbourhood quality and wellbeing. Markers of neighbourhood quality such as crime, noise, litter, and poor lighting were associated with functional loss (Schootman et al. 2010) and functional limitations (Balfour and Kaplan 2002). Neighbourhood deprivation was associated with poor health, psychological distress. Caution should be applied when interpreting these findings as in most cases, the outcome variables were self-reported. Findings from this review also highlight significant gaps in terms of the impact of features of the neighbourhood environment such as safety, connectivity and deprivation on mental wellbeing. However, a systematic review by Truong and Ma (2006) reported associations between neighbourhood deprivation and markers of mental wellbeing. General environmental improvements such as adequate lighting and neighbourhood safety initiatives can reduce the fear

of crime (Lorenc et al. 2013) and lead to improvements in walking levels (Van Cauwenberg et al. 2011).

Strengths and limitations

One of the main strengths of this review is its clear and systematic approach to the synthesis and appraisal of the quality of all empirical peer-reviewed evidence reporting on the measurable impact of neighbourhood design environment on health and wellbeing at a population level. Findings from the study also highlight areas where there are significant gaps in the evidence base and areas deserving further scrutiny due to inconsistent findings. The evidence provided in this review has the potential to inform the priorities for further research on the neighbourhood environment and health.

This study also has some limitations, which are not exclusive to its design. Only 22 of identified studies (n = 39) were considered to be of moderate or strong quality and included in the review. The majority of the studies deemed to be of weak quality were cross-sectional, lacked objective measures of exposure and outcome variables and included small sample size. The limitations of over-relying on self-reported measures of exposure and outcomes have been well established (Fan et al. 2006). The validity and reliability of findings from research studies are determined by the rigour and robustness of the study design. RCTs and other natural experimental designs can produce stronger explanations and inference about causality than observational studies albeit the difficulty in designing experimental studies in the built and natural environment field have been well documented (Gebel et al. 2010, Benton et al. 2016, Bird et al. 2017). Policies and guidelines about the built environment and health should be underpinned by strong and robust evidence (Ige et al. 2018). Benton et al. (2016) support the argument for evidence-based policy and practice in the built environment and health research domain. The authors reported a contradiction between the quality of studies included in their review and the evidence-based recommendations from a NICE guideline (NICE, 2008). The authors argued that policy recommendations in the field of the built environment and health are often underpinned by inadequate evidence (Benton et al. 2016).

Conclusion

This review identified 39 eligible studies investigating the associations between various features of the neighbourhood environment on health and wellbeing. Our findings broadly strengthen the argument for integrating health and wellbeing into the design of the neighbourhood environment. We also recommend that policymakers in the built environment and health nexus consider not only the evidence of associations or causality but also take into consideration the strengths, weakness, and limitations of the evidence. Policies and guidelines on modifying the built and natural environment should be underpinned by robust evidence, yet despite the abundant literature investigating the impact of several neighbourhood design features on health, the methodological limitations and poor study design of many of these studies give rise to several unanswered questions. Further empirical studies with transparent and clear design are needed to investigate the relationship between neighbourhood greenness and mental health and to understand the associations between neighbourhood walkability and physical activity.

What this study adds

This study provides a holistic and robust assessment of the associations between all aspects of neighbourhood environment and wellbeing at a population level. This is unlike existing systematic reviews that only consider associations between specific neighbourhood design features (Twohig-Bennett and Jones 2018) on predefined health outcomes (Van Cauwenberg et al. 2011, Smith et al. 2017). The holistic nature of evidence presented in this study supports the consideration of the interactive effects of various design features and outcome measures across the life-course.

The robust approach of identifying and assessing the quality of existing evidence also enabled the identification of research gaps in relation to the nature of evidence in this field. In particular findings from this research provides a rationale for advocating for further research on the impact of neighbourhood design features such as street connectivity, green space and safety on physical and mental wellbeing.

Disclosure statement

No potential conflict of interest was reported by the authors.

Funding

This work was supported by the Wellcome Trust [106857/Z/ 15/Z].

Notes on contributors

The authors comprise of a multi-disciplinary team across public health, policy planning, and environmental science discipline at the University of the West of England (UWE). The lead author, Janet Ige-Elegbede is a Research Fellow in Public Health at the Centre for Public Health and Wellbeing (CPHW). Janet's primarily investigates the complex associations between the built environment and public health. Paul Pilkington is an Associate Professor in Public health at CPHWB specialising in healthy and sustainable environments. Judy Orme is an Emeritus Professor of public-health and sustainability. Ben Williams and Emily Prestwood are researchers with vast experience in air pollution. Laurence Carmichael is the Head of the WHO Collaborating Centre

for Healthy Urban Environments while Daniel Black is an independent planning policy consultant.

ORCID

Janet Ige-Elegbede http://orcid.org/0000-0001-6639-

Paul Pilkington http://orcid.org/0000-0002-5408-361X Ben Williams http://orcid.org/0000-0002-2875-3384

References

Andrusaityte, S., et al., 2016. Associations between neighbourhood greenness and asthma in preschool children in Kaunas, Lithuania: a case-control study. BMJ open, 6 (4), e010341. doi:10.1136/bmjopen-2015-010341.

Annerstedt, M., et al., 2012. Green qualities in the neighbourhood and mental health-results from a longitudinal cohort study in Southern Sweden. BMC public health, 12 (1), 1.

Balfour, J.L. and Kaplan, G.A., 2002. Neighborhood environment and loss of physical function in older adults: evidence from the Alameda County Study. American journal of epidemiology, 155 (6), 507-515.

Barton, H., et al., eds., 2015. The Routledge handbook of planning for health and well-being: shaping a sustainable and healthy future. Oxford: Routledge.

Barton, H. and Grant, M., 2006. A health map for the local human habitat. The journal for the royal society for the promotion of health, 126 (6), 252-253.

Beard, J.R. and Petitot, C., 2010. Ageing and urbanization: can cities be designed to foster active ageing? Public health reviews [online], 32 (2), 1.

Benton, J.S., et al., 2016. The effect of changing the built environment on physical activity: a quantitative review of the risk of bias in natural experiments. International journal of behavioral nutrition and physical activity, 13 (1), 107.

Berke, E.M., et al., 2007. Protective association between neighbourhood walkability and depression in older men. Journal of the American geriatrics society, 55 (4), 526–533.

Bird, E., et al., 2017. Public Health and Wellbeing Research Group, Healthy people healthy places evidence tool: Evidence and practical linkage for design, planning and health. Technical Report. University of the West of England, Bristol. Available from: http://eprints.uwe.ac.uk/31390.

Bird, E.L., et al., 2018. Built and natural environment planning principles for promoting health: an umbrella review. BMC public health, 18 (1), 930.

Black, D., et al., 2018. Moving Health Upstream in Urban Development: Reflections on the Operationalisation of a Trans-disciplinary Case Study, Global Challenges, Wiley. https://onlinelibrary.wiley.com/doi/full/10.1002/ gch2.201700103 (PDF).

Blackson, H., 2012. The five Cs of neighbourhood planning. Recuperado de. http://bettercities. net/news-opinion/blogs/ howard-blackson/18813/fve-cs-neighborhood-planning.

Boardman, J.D. and Saint Onge, J.M., 2005. Neighborhoods and adolescent development. Children, youth and environments, 15 (1), 138.

Chillón, P., et al., 2011. A systematic review of interventions for promoting active transportation to school. International journal of behavioral nutrition and physical activity, 8 (1), 10.

Chiu, M., et al., 2016. Moving to a highly walkable neighincidence of hypertension: bourhood and



- propensity-score matched cohort study. Environmental health perspectives [Online], 124 (6), 754.
- Chudyk, A.M., et al., 2017. Neighborhood walkability, physical activity, and walking for transportation: A cross-sectional study of older adults living on low income. BMC geriatrics, 17 (1), 82.
- Dannenberg, A., Frumkin, H., and Jackson, R., 2011. Making healthy places: a built environment for health, well-being, and sustainability. Washington, DC: Island
- Durand, C.P., et al., 2011. A systematic review of built environment factors related to physical activity and obesity risk: implications for smart growth urban planning. *Obesity reviews*, 12, 173–182.
- Fan, X., et al., 2006. An exploratory study about inaccuracy and invalidity in adolescent self-report surveys. Field methods, 18, 223-244. http://fmx.sagepub.com/content/
- Fiechtner, L., et al., 2015. Food environments and childhood weight status: effects of neighbourhood median income. Childhood obesity, 11 (3), 260-268.
- Fitzpatrick-Lewis, D., et al., 2011. Effectiveness of interventions to improve the health and housing status of homeless people: a rapid systematic review. BMC public health, 11 (1), 638.
- Freedman, V.A., et al., 2008. Neighborhoods and disability in later life. Social science & medicine, 66 (11), 2253-2267.
- Frei, P., et al., 2013. Residential distance to high-voltage power lines and risk of neurodegenerative diseases: a Danish population-based case-control study. American journal of epidemiology, 177 (9): 970-978.
- Gebel, K., Bauman, A.E., and Bull, F.C., 2010. Built environment: walkability of neighbourhoods. In: Evidence-based public health: effectiveness and efficiency. Oxford: Oxford University Press, 298.
- Gustafsson, P.E., et al., 2013. Residential selection across the life course: adolescent contextual and individual determinants of neighbourhood disadvantage in mid-adulthood. PloS one, 8 (11), e80241.
- Gustafsson, P.E., et al., 2014. Life-course accumulation of neighbourhood disadvantage and allostatic load: empirical integration of three social determinants of health frameworks. American journal of public health, 104 (5),
- Hartig, T., et al., 2014. Nature and health. Annual review of public health, 35, 207-228.
- Ige, J., et al., 2018. The relationship between buildings and health: a systematic review. Journal of public health, Available from: http://eprints.uwe.ac.uk/37521.
- Ige, J., et al., 2019. Methods of identifying and recruiting older people at risk of social isolation and loneliness: a mixed methods review. BMC medical research methodology, 19 (1), 1–11.
- Jackson, N. and Waters, E., 2005. Criteria for the systematic review of health promotion and public health interventions. *Health promotion international*, 20 (4), 367–374.
- Jadad, A.R., et al., 1996. Assessing the quality of reports of randomized clinical trials: is blinding necessary? Controlled clinical trials, 17 (1), 1–12.
- James, P., Hart, J.E., and Laden, F., 2015. Neighborhood walkability and particulate air pollution in a nationwide cohort of women. Environmental research, 142, 703-711.
- Jokela, M., 2015. Does neighbourhood deprivation cause poor health? Within-individual analysis of movers in a prospective cohort study. Journal of epidemiology and community health, 69 (9).
- Lees, E., Redman, H., and Holy, L., 2014. Healthy Built environment linkages: a toolkit for design, planning,

- health: healthy transportation networks. Vancouver: Provincial Health Services Authority.
- Liberati, A., et al., 2009. The PRISMA statement for reporting systematic reviews and meta-analyses of studies that evaluate health care interventions: explanation and elaboration. PLoS medicine, 6 (7), e1000100.
- Lorenc, T., et al., 2013. Fear of crime and the environment: systematic review of UK qualitative evidence. BMC public health, 13, 1: 1.
- Mackenbach, J.D., et al., 2014. Obesogenic environments: a systematic review of the association between the physical environment and adult weight status, SPOTLIGHT project. BMC public health, 14, 233.
- Mecredy, G., Pickett, W., and Janssen, I., 2011. Street connectivity is negatively associated with physical activity in Canadian youth. International journal of environmental research and public health, 8 (8), 3333-3350.
- Melis, G., et al., 2015. The effects of the urban built environment on mental health: A cohort study in a large northern Italian city. International journal of environmental research and public health, 12 (11), 14898-14915.
- Michael, Y.L., et al., 2006. Measuring the influence of built neighborhood environments on walking in older adults. *Journal of aging and physical activity*, 14 (3), 302–312.
- Mueller, N., et al., 2016. Urban and transport planning related exposures and mortality: a health impact assessment for cities. Environmental health perspectives, 125 (1), 89-96.
- Mulrow, C.D., Cook, D.J., and Davidoff, F., 1997. Systematic reviews: critical links in the great chain of evidence. Annals of internal medicine, 126 (5), 389-391.
- National Institute for Health and Clinical Excellence (2008). Physical activity and the environment. Manchester. Available from: http://www.sportsthinktank.com/ uploads/nice-guildines-on-built-environment.pdf
- O'campo, P., et al., 1997. Neighborhood risk factors for low birthweight in Baltimore: a multilevel analysis. American journal of public health, 87 (7), 1113-1118.
- Paquet, C., et al., 2014. Food environment, walkability, and public open spaces are associated with incident development of cardio-metabolic risk factors in a biomedical cohort. Health & place, 28, 173-176.
- Picavet, H.S.J., et al., 2016. Greener living environment healthier people?: exploring green space, physical activity and health in the Doetinchem Cohort Study. Preventive medicine, 89, 7-14.
- Public Health England, 2017. Spatial planning and health: an evidence resource for planning and designing healthier places. Available from: https://assets.pub lishing.service.gov.uk/government/uploads/system/ uploads/attachment_data/file/729727/spatial_plan ning_for_health.pdf.
- Renalds, A., Smith, T.H., and Hale, P.J., 2010. A systematic review of built environment and health. Family & community health, 33 (1), 68-78.
- Richardsen, K.R., et al., 2016. Objectively recorded physical activity in pregnancy and postpartum in a multi-ethnic cohort: association with access to recreational areas in the neighbourhood. International journal of behavioral nutrition and physical activity, 13 (1), 1.
- Saelens, B.E. and Handy, S.L., 2008. Built environment correlates of walking: a review. Medicine and science in sports and exercise, 40 (7), S550-66.
- Schempf, A., Strobino, D., and O'Campo, P., 2009. Neighborhood effects on birthweight: an exploration of psychosocial and behavioral pathways in Baltimore, 1995-1996. Social science & medicine, 68 (1), 100-110.



- Schootman, M., et al., 2010. Neighborhood conditions, diabetes, and risk of lower-body functional limitations among middle-aged African Americans: a cohort study. BMC public health, 10 (1), 1.
- Smith, M., et al., 2017. Systematic literature review of built environment effects on physical activity and active transport-an update and new findings on health equity. International journal of behavioral nutrition and physical activity, 14 (1), 158.
- Sriram, U., et al., 2016. Neighborhood walkability and adiposity in the women's health initiative cohort. American journal of preventive medicine, 51 (5), 722-730.
- Sugiyama, T., et al., 2010. Associations between recreational walking and attractiveness, size, and proximity of neighborhood open spaces. American journal of public health, 100 (9), 1752-1757
- Swartz, M.K., 2011. The PRISMA statement: a guideline for systematic reviews and meta-analyses. Journal of pediatric health care, 25, 1.
- Talen, E. and Koschinsky, J., 2013. The walkable neighbourhood: A literature review. International journal of sustainable land use and urban planning, 1, 1.
- Tamosiunas, A., et al., 2014. Accessibility and use of urban green spaces, and cardiovascular health: findings from a Kaunas cohort study. Environmental health, 13 (1), 1.
- The Young Foundation, 2010. How can Neighbourhoods be understood and defined. https://youngfoundation. org/wp-content/uploads/2012/11/How-canneighbourhoods-be-understood-and-defined-August -2010.pdf [Accessed 8 Mar 2018].

- Thomas, B.H., et al., 2004. A process for systematically reviewing the literature: providing the research evidence for public health nursing interventions. Worldviews evidence based nursing, 1 (3), 176-184.
- Truong, K.D. and Ma, S., 2006. A systematic review of relations between neighborhoods and mental health. The journal of mental health policy and economics, 9 (3), 137–154.
- Twohig-Bennett, C. and Jones, A., 2018. The health benefits of the great outdoors: A systematic review and meta-analysis of greenspace exposure and health outcomes. Environmental research, 166, 628-637.
- UPSTREAM, 2018. Moving planetary health upstream in urban development decision-making - a three-year pilot research project. Bristol, United Kingdom.
- Van Cauwenberg, J., et al., 2011. Relationship between the physical environment and physical activity in older adults: a systematic review. Health & place, 17 (2), 458-469.
- van den Berg, M.M., et al., 2019. Do physical activity, social cohesion, and loneliness mediate the association between time spent visiting green space and mental health? Environment and behavior, 51 (2), 144-166.
- Villanueva, K., et al., 2013. The impact of the built environment on health across the life course: design of a cross-sectional data linkage study. BMJ open, 3 (1), e002482.
- Villeneuve, P.J., et al., 2012. A cohort study relating urban green space with mortality in Ontario, Canada. Environmental research, 115, 51-58.
- World Bank, 2017. Country and lending groups. World Bank. Available from: https://datahelpdesk.worldbank. org/knowledgebase/articles/906519#High_income.

Included and further excluded studies

- (1) Droomers, M., Jongeneel-Grimen, B., Kramer, D., de Vries, S., Kremers, S., Bruggink, J.W., van Oers, H., Kunst, A.E. and Stronks, K., 2016. The impact of intervening in green space in Dutch deprived neighbourhoods on physical activity and general health: results from the quasi-experimental URBAN40 study. Journal of epidemiology and community health, 70(2), pp.147-154.
- (2) Sriram, U., LaCroix, A.Z., Barrington, W.E., Corbie-Smith, G., Garcia, L., Going, S.B., LaMonte, M.J., Manson, J.E., Sealy-Jefferson, S., Stefanick, M.L. and Waring, M.E., 2016. Neighborhood Walkability and Adiposity in the Women's Health Initiative Cohort. American journal of preventive medicine.
- (3) Picavet, H.S.J., Milder, I., Kruize, H., de Vries, S., Hermans, T. and Wendel-Vos, W., 2016. Greener living environment healthier people?: Exploring green space, physical activity and health in the Doetinchem Cohort Study. *Preventive medicine*, 89, pp.7–14.
- (4) Pikora, T.J., Giles-Corti, B., Knuiman, M.W., Bull, F. C., Jamrozik, K. and Donovan, R.J., 2006. Neighborhood environmental factors correlated with walking near home: Using SPACES. Medicine and Science in Sports and Exercise, 38(4), pp.708–714.
- (5) Foster, C., Hillsdon, M. and Thorogood, M., 2004. Environmental perceptions and walking in English adults. Journal of epidemiology and community health, 58(11), pp.924-928.
- (6) Ritz, B., Lee, P.C., Hansen, J., Lassen, C.F., Ketzel, M., Sørensen, M. and Raaschou-Nielsen, O., 2016. Trafficrelated air pollution and parkinson's disease in denmark: a case-control study. Environmental health perspectives, 124(3), p.351.
- (7) Melis, G., Gelormino, E., Marra, G., Ferracin, E. and Costa, G., 2015. The effects of the urban built environment on mental health: A cohort study in a large northern Italian city. International journal of environmental research and public health, pp.14898-14,915.
- (8) Frei, P., Poulsen, A.H., Mezei, G., Pedersen, C., Salem, L.C., Johansen, C., Röösli, M. and Schüz, J., 2013. Residential distance to high-voltage power lines and risk of neurodegenerative diseases: a Danish population-based case-control study. American journal of epidemiology, p.kws334.
- (9) Egan, M., Kearns, A., Katikireddi, S.V., Curl, A., Lawson, K. and Tannahill, C., 2016. Proportionate universalism in practice? A quasi-experimental study (GoWell) of a UK neighbourhood renewal programme's impact on health inequalities. Social Science & Medicine, 152, pp.41-49.
- (10) Richardsen, K.R., Mdala, I., Berntsen, S., Ommundsen, Y., Martinsen, E.W., Sletner, L. and Jenum, A.K., 2016. Objectively recorded physical activity in pregnancy and postpartum in a multi-ethnic cohort: association with access to recreational areas in the neighbourhood. International Journal of Behavioral Nutrition and Physical Activity, 13(1), p.1.
- (11) James, P., Hart, J.E. and Laden, F., 2015. Neighborhood walkability and particulate air pollution in a nationwide cohort of women. Environmental research, 142, pp.703-711.
- (12) Wells, N.M. and Yang, Y., 2008. Neighborhood design and walking: a quasi-experimental longitudinal study. American journal of preventive medicine, 34(4), pp.313-319.

- (13) Schootman, M., Andresen, E.M., Wolinsky, F.D., Miller, J.P., Yan, Y. and Miller, D.K., 2010. Neighborhood conditions, diabetes, and risk of lower-body functional limitations among middle-aged African Americans: a cohort study. BMC public health, 10(1), p.1.
- (14) Chiu, M., Rezai, M.R., Maclagan, L.C., Austin, P.C., Shah, B.R., Redelmeier, D.A. and Tu, J.V., 2016. Moving to a highly walkable neighborhood and incidence of hypertension: a propensity-score matched cohort study. Environmental Health Perspectives (Online), 124(6), p.754.
- (15) Annerstedt, M., Östergren, P.O., Björk, J., Grahn, P., Skärbäck, E. and Währborg, P., 2012. Green qualities in the neighbourhood and mental health-results from a longitudinal cohort study in Southern Sweden. BMC *public health, 12*(1), p.1.
- (16) Paquet, C., Coffee, N.T., Haren, M.T., Howard, N.J., Adams, R.J., Taylor, A.W. and Daniel, M., 2014. Food environment, walkability, and public open spaces are associated with incident development of cardiometabolic risk factors in a biomedical cohort. Health & place, 28, pp.173-176.
- (17) Shepherd, M., Austin, P. and Chambers, J., 2010. Driveway runover, the influence of the built environment: a case control study. Journal of paediatrics and *child health*, 46(12), pp.760–767.
- (18) Jokela, M., 2015. Does neighbourhood deprivation cause poor health? Within-individual analysis of movers in a prospective cohort study. Journal of epidemiology and community health, pp.jech-2014.
- (19) Andrusaityte, S., Grazuleviciene, R., Kudzyte, J., Bernotiene, A., Dedele, A. and Nieuwenhuijsen, M.J., 2016. Associations between neighbourhood greenness and asthma in preschool children in Kaunas, Lithuania: a case-control study. BMJ open, 6(4), p.e010341.
- (20) Tamosiunas, A., Grazuleviciene, R., Luksiene, D., Dedele, A., Reklaitiene, R., Baceviciene, M., Vencloviene, J., Bernotiene, G., Radisauskas, R., Malinauskiene, V. and Milinaviciene, E., 2014. Accessibility and use of urban green spaces, and cardiovascular health: findings from a Kaunas cohort study. Environmental Health, 13(1), p.1.
- (21) Villeneuve, P.J., Jerrett, M., Su, J.G., Burnett, R.T., Chen, H., Wheeler, A.J. and Goldberg, M.S., 2012. A cohort study relating urban green space with mortality in Ontario, Canada. Environmental research, 115, pp.51-58.
- (22) Addy, C.L., Wilson, D.K., Kirtland, K.A., Ainsworth, B. E., Sharpe, P. and Kimsey, D., 2004. Associations of perceived social and physical environmental supports with physical activity and walking behavior. American journal of public health, 94(3), pp.440-443.
- (23) Ainsworth, B.E., Wilcox, S., Thompson, W.W., Richter, D.L. and Henderson, K.A., 2003. Personal, social, and physical environmental correlates of physical activity in African-American women in South Carolina. American journal of preventive medicine, 25 (3), pp.23–29.
- (24) Balfour, J.L. and Kaplan, G.A., 2002. Neighborhood environment and loss of physical function in older adults: evidence from the Alameda County Study. American Journal of Epidemiology, 155(6), pp.507-515.
- (25) Berke, E.M., Gottlieb, L.M., Moudon, A.V. and Larson, E.B., 2007. Protective association between neighborhood walkability and depression in older men. Journal of the American Geriatrics Society, 55(4), pp.526-533.
- (26) Cohen, D.A., Golinelli, D., Williamson, S., Sehgal, A., Marsh, T. and McKenzie, T.L., 2009. Effects of park

- - improvements on park use and physical activity: policy and programming implications. American journal of preventive medicine, 37(6), pp.475-480.
- (27) De Meester, F., Van Dyck, D., De Bourdeaudhuij, I., Deforche, B., Sallis, J.F. and Cardon, G., 2012. Active living neighborhoods: is neighborhood walkability a key element for Belgian adolescents?. BMC public health, 12(1), p.1.
- (28) Deshpande, A.D., Baker, E.A., Lovegreen, S.L. and Brownson, R.C., 2005. Environmental correlates of physical activity among individuals with diabetes in the rural midwest. Diabetes Care, 28(5), pp.1012-1018.
- (29) Freedman, V.A., Grafova, I.B., Schoeni, R.F. and Rogowski, J., 2008. Neighborhoods and disability in later life. Social science & medicine, 66(11), pp.2253-2267.
- (30) Giles-Corti, B., Broomhall, M.H., Knuiman, M., Collins, C., Douglas, K., Ng, K., Lange, A. and Donovan, R.J., 2005. Increasing walking: how important is distance to, attractiveness, and size of public open space?. American journal of preventive medicine, 28(2), pp.169–176.
- (31) Grafova, I.B., Freedman, V.A., Kumar, R. and Rogowski, J., 2008. Neighborhoods and obesity in later life. American Journal of Public Health, 98(11), pp.2065-2071.
- (32) Michael, Y.L., Beard, T., Choi, D., Farquhar, S. and Carlson, N., 2006. Measuring the influence of built neighborhood environments on walking in older adults.
- (33) Prince, S.A., Kristjansson, E.A., Russell, K., Billette, J.M., Sawada, M.C., Ali, A., Tremblay, M.S. and Prud'homme,

- D., 2012. Relationships between neighborhoods, physical activity, and obesity: a multilevel analysis of a large Canadian city. Obesity, 20(10), pp.2093-2100.
- (34) West, S.T. and Shores, K.A., 2015. Does building a greenway promote physical activity among proximate residents?. Journal of physical activity & health, 12(1).
- (35) Owen, N., Cerin, E., Leslie, E., Coffee, N., Frank, L.D., Bauman, A.E., Hugo, G., Saelens, B.E. and Sallis, J.F., 2007. Neighborhood walkability and the walking behavior of Australian adults. American journal of preventive medicine, 33(5), pp.387-395.
- (36) Van Herzele, A. and de Vries, S., 2012. Linking green space to health: a comparative study of two urban neighbourhoods in Ghent, Belgium. Population and Environment, 34(2), pp.171-193.
- (37) Sugiyama, T., Thompson, C.W. and Alves, S., 2009. Associations between neighborhood open space attributes and quality of life for older people in Britain. Environment and Behavior, 41(1), pp.3–21.
- (38) Sugiyama, T., Francis, J., Middleton, N.J., Owen, N. and Giles-Corti, B., 2010. Associations between recreational walking and attractiveness, size, and proximity of neighborhood open spaces. American Journal of Public Health, 100(9), pp.1752-1757.
- (39) Mueller, N., Rojas-Rueda, D., Basagaña, X., Cirach, M., Cole-Hunter, T., Dadvand, P., Donaire-Gonzalez, D., Foraster, M., Gascon, M., Martinez, D. and Tonne, C., 2016. Urban and transport planning related exposures and mortality: a health impact assessment for cities. Environ. Health Perspect. in print.

Further excluded studies

- (1) Kingsbury, M., Kirkbride, J.B., McMartin, S.E., Wickham, M.E., Weeks, M. and Colman, I., 2015. Trajectories of childhood neighbourhood cohesion and adolescent mental health: evidence from a national Canadian cohort. Psychological medicine, 45(15), pp.3239-3248.
- Gern, J.E., Visness, C.M., Gergen, P.J., Wood, R.A., Bloomberg, G.R., T O'Connor, G., Kattan, M., Sampson, H.A., Witter, F.R., Sandel, M.T. and Shreffler, W. G., 2009. The Urban Environment and Childhood Asthma (URECA) birth cohort study: design, methods, and study population. BMC pulmonary medicine, 9(1), p.1.
- (3) Bosma, H., van de Mheen, H.D., Borsboom, G.J. and Mackenbach, J.P., 2001. Neighborhood socioeconomic status and all-cause mortality. American Journal of Epidemiology, 153(4), pp.363-371.
- Roux, A.V.D., Borrell, L.N., Haan, M., Jackson, S.A. and Schultz, R., 2004. Neighbourhood environments and mortality in an elderly cohort: results from the cardiovascular health study. Journal of epidemiology and community health, 58(11), pp.917-923.
- Astell-Burt, T., Feng, X. and Kolt, G.S., 2016. Large-scale investment in green space as an intervention for physical activity, mental and cardiometabolic health: study protocol for a quasi-experimental evaluation of a natural experiment. BMJ open, 6(4), p.e009803.
- (6) Jamshidi, E., Moradi, A. and Majdzadeh, R., 2016. Environmental risk factors contributing to traffic accidents in children: a case-control study. International Journal of Injury Control and Safety Promotion, pp.1-7.
- Newbury, J., Arseneault, L., Caspi, A., Moffitt, T.E., Odgers, C.L. and Fisher, H.L., 2016. Why are Children in Urban Neighborhoods at Increased Risk for Psychotic Symptoms? Findings From a UK Longitudinal Cohort Study. Schizophrenia bulletin, p.sbw052.